City and County of Swansea

Building at Risk Register

Update 1 – May 2016

The City and County of Swansea has 515 listed buildings, structures and monuments. Whilst the great majority are in good condition, there are a number of buildings that have fallen into disuse, dereliction and disrepair. These are commonly referred to as 'Buildings at Risk'.

This register documents the listed buildings known to be at risk due to neglect and decay within the City and County of Swansea as of May 2016 (updated from initial survey in December 2013). The table below shows the current number of listed buildings at risk and compares this with the situation in 2013.

Year	Number of listed buildings at risk	% of total (515)
2013	48	9.3%
2016	45	8.7%

Since 2013 the following listed buildings/ structures have been repaired and removed from the listed building at risk register:

- LB329 Canal boundary wall, copperworks
- LB059 Lime Kiln, copperworks
- LB058 Tramway pillar, copperworks
- LB057 Copper slag abutment, copperworks
- LB235 Swiss Cottage, Singleton Park
- LB238 & 241 Roman Bridge, Blackpill
- LB489 Scotts Pit, Birchgrove
- LB477 Observatory, Penllagear

Since 2013 the following listed buildings have been added to the listed building at risk register

- LB185 Dinas Noddfa Chapel
- LB186 Brynhyfryd Chapel
- LB193 & 194 New Siloh Chapel
- LB041 Penrice Castle Ruins
- LB492 Quay Walls at former Upper Bank Works

Appendix 1 contains details of the listed buildings removed from the at risk register and this will be updated from time to time as necessary. The photos were taken during 2013 and updated in 2015 and they give a good indication of the current external condition. The purpose of the Register is to keep attention focused on neglected buildings, and to help prioritise action to deal with them. It may also be useful for anyone looking for a property to repair and re-use.

Please note that many of the listed buildings on this register are privately owned and as such they and the associated external areas are private property. The fact that the buildings are at risk indicates that they are in a poor condition and may be dangerous.

For more information please contact the Design and Conservation Team on 01792 635794.

## Key to the following tables

Name: This gives the common name of the building or structure. However they may be other local references

shown in brackets.

**Address:** This indicates the general location of the building or structure.

**Community:** This indicates the Ward in which the building or structure is located

**Listed Building ref:** This is the reference number used by the City and County of Swansea for identification

**Grade:** indicates the grade of listing

Conservation Area?: This indicates whether the building or structure is located in a Conservation Area

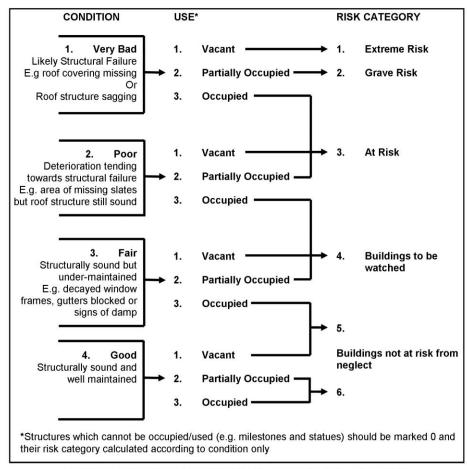
**Current Condition:** This provides a brief summary of the current condition as of the date on the front cover

**Current situation:** This indicates what action or discussion is currently underway as of the date on the front cover.

**Risk grade:** This gives an indication of the severity of the risk issues

## Categories of risk

The register includes an indication of current condition and use, this is based on guidelines set out by English Heritage and is determined as follows:



ENGLISH HERITAGE GUIDELINES TO ASSESS DEGREE OF RISK

Name Laboratory building

Address Yorkshire Imperial Metal

Works, Neath Road, Landore,

Swansea

**Community** Landore

Ownership Council

Listed Building

ref

LB188

No

Grade of listing

Conservation

Area?

**Current Condition and** 

use

Urgent works were undertaken in 2013 to remove collapsed roof

structure, underpin walls and rebuild masonry/ wall tops

**Risk Grade** 1 – Extreme Risk

Current situation/ action needed

Still at extreme risk but risk of imminent collapse averted

and main walls now structurally sound.



Name Vivian Locomotive shed

**Address** Landore, Swansea

Community Landore

**Ownership** Council

**Listed Building** LB328

ref

**Grade of listing** Ш

Conservation No

Area?

Current **Condition and** 

The remaining structure was propped with scaffold


framework in ...... use

**Risk Grade** 1 – Extreme Risk

Current situation/ action needed

Scaffold is a holding position. Building is still

deteriorating.



Name Vivian Engine House

Address Yorkshire Imperial Metal

Works, Neath Road, Landore, Swansea

**Community** Landore

Ownership Council

Listed Building

ref

LB189

Grade of listing

Conservation

Area?

No

**Current Condition and** 

use

Roofless and devoid of

internal features

**Risk Grade** 1 – Extreme Risk

Current situation/ action needed

Scope of repairs and potential uses to be drawn

up.

No work since 2013 BAR

report



Name Vivian Engine House

Chimney

Address Yorkshire Imperial Metal

LB190

No

Works, Neath Road, Landore, Swansea

**Community** Landore

Ownership Council

**Listed Building** 

ref

Grade of listing LI

Conservation

Area?

In need of repointing

**Current Condition and** 

use

**Risk Grade** 3 – At Risk

Current situation/ action needed

Inspected by steeple jack and vegetation removed. This has confirmed that the chimney is structurally sound but that repointing is required. Level of risk

reduced from 2013

assessment.



Name Musgrave Engine House &

adjacent Chimney Stack

Address Yorkshire Imperial Metal

Works, Neath Road, Landore, Swansea

**Community** Landore

Ownership Council

**Listed Building** 

ref

use

LB061

Grade of listing II'

**Conservation Area?** 

No

**Current Condition and** 

Copper slag bricks are spalling. Roof less.
Musgrave engine in situ

Also a Scheduled Ancient

Monument

**Risk Grade** 1 – Extreme Risk

Current situation/ action needed

Scope of repairs has been drawn up and sources of

funding is being investigated.



Name Canteen building

(Power House)

Address Yorkshire Imperial Metal

Works, Neath Road, Landore,

Swansea

**Community** Landore

Ownership Council

**Listed Building** 

ref

LB060

Grade of listing

Conservation

Area?

No

**Current Condition and** 

use

This building was reroofed in the 1980. Fire damaged at a later date and now roofless and devoid of most internal features. The walls are in reasonable condition. Metal

trusses remain in situ.

**Risk Grade** 1 – Extreme Risk

Current situation/ action needed

Building proposed for HLF Heritage Enterprise project for conversion to distillery and visitor centre for copperworks



Name Quay Walls at former Upper

Bank Works

**Address** East bank of River Tawe

**Community** Landore

Ownership Council

Listed Building

ref

LB492

Grade of listing

Conservation

Area?

No

**Current Condition and** 

use

Disrupted by vegetation and

access difficult

**Risk Grade** 3 – At risk

**Current situation/** 

Vegetation removal and

action needed consolidation



Name Veranda House

Address Singleton Park, Sketty,

Swansea

**Community** Sketty

Ownership Council

**Listed Building** 

ref

LB233

Grade of listing

Conservation

Area?

Yes

**Current Condition and** 

use

Derelict and Fire damaged.

Located in a Historic Park

**Risk Grade** 1 – Extreme Risk

Current situation/ action needed

Building made safe in summer of 2013 following

fire damage.



Name Clyne Gardens Glass

Houses

Address Clyne Castle, Mill Lane,

Swansea

**Community** Mayals

Ownership Council

**Listed Building** 

ref

LB338

Grade of listing

Conservation

Area?

No

**Current Condition and** 

use

Listed in a ruinous state

Located in a Historic Park

**Risk Grade** 1 – Extreme Risk

Current situation/ action needed

In a very poor condition and fenced to prevent public

access.



Name Morfa Bridge (also known

as the Bascule Bridge)

**Address** Normandy Road,

Bonymaen/Landore

**Community** Landore/Bonymaen

Ownership Council

**Listed Building** 

ref

LB062/0491

Grade of listing LI

Conservation

Area?

No

Current
Condition and

use

In a poor structural

condition

Also a Scheduled Ancient

Monument

**Risk Grade** 1 – Extreme Risk

Current situation/ action needed

Condition being monitored.

Fenced to restrict public access and navigation not

allowed below.

Detailed condition survey undertaken and repair proposals being drawn up.



Name Former Annealing building

at Beaufort tinplate works

**Address** Beaufort Road, Morriston,

Swansea

**Community** Llansamlet

Ownership Council

**Listed Building** 

ref

LB064

Grade of listing LI

Conservation

Area?

No

Current
Condition and

use

Roof has been removed. Now a shell. Walls are in reasonable condition. No internal features remain.

**Risk Grade** 1 – Extreme Risk

Current situation/ action needed

In an isolated location – difficult to reuse as a stand alone structure. Best option may be to require reuse as part of development of wider Council owned site.



Name The Ivy Tower

Address Clyne Woods off Mill Lane,

Blackpill, Swansea

**Community** Mayals

Ownership Council

**Listed Building** 

ref

LB386

Grade of listing LI

Conservation

Area?

No

**Current Condition and** 

use

In need of vegetation removal, repointing and works to internal space.

Also a Scheduled Ancient

Monument

Potential for arsenic

contamination

Fenced to reduce risk from

falling masonry

**Risk Grade** 3 – at risk

Current situation/ action needed

No proposals at present



Name Bridge over Lower Clydach

below Glynmeithrim Uchaf

**Address** Cwm Clydach, Mawr,

Swansea

Community Mawr

**Ownership** Council

**Listed Building** 

ref

LB485

**Grade of listing** LI

Conservation

Area?

No

Current Still in use as part of adopted

**Condition and** 

use

highway

**Risk Grade** 3 – at risk

**Current situation/** action needed

No proposals at present



Name Manselton School and

attached block

**Address** Manor Road, Manselton,

Swansea

**Community** Cwmbwrla

**Ownership** Private

**Listed Building** LB182/188

ref

**Grade of listing** LI

Conservation No

Area?

Current School closed July 2015

**Condition and** 

use

Building sold by Council and

is currently vacant

3 – at risk **Risk Grade** 

Current situation/ action needed

No work since 2013

Risk grade increased due to

lack of maintenance and

vacancy



Name Palace Theatre

Address High Street, Swansea

**Community** Castle

**Ownership** Private

**Listed Building** 

ref

et .

Grade of listing

**Conservation Area?** 

No

LB065

Current Condition and use Urgent works to remove vegetation and repair masonry and roof completed in 2015

Interior is badly affected by dry rot and water ingress

**Risk Grade** 3 – At risk

Current situation/ action needed

Ongoing discussions with owner to ensure sustainable

reuse of the building. Level of risk reduced

following completion of

urgent works





Name Danbert House

(also known as Dunbar

House)

Address Morfydd Street, Morriston,

Swansea

**Community** Morriston

**Ownership** Private

**Listed Building** 

ref

LB224

Grade of listing

Conservation

Area?

No

**Current Condition and** 

use

Roofless, significant vegetation established on building. Devoid of internal

features.

**Emergency partial** 

demolition of chimneys and southern gables undertaken due to safety concerns

Enforced sale to new owner

**Risk Grade** 1 – Extreme Risk

Current situation/

**Pre-applications** 

discussions for conversion

to flats



Name Dinas Noddfa Chapel

LB185

No

Address Dinas Street

**Community** Landore

**Ownership** Private

Listed Building

ref

Grade of listing

Conservation

Area?

Current
Condition and

use

Chapel closed and sold

Permission granted in 2014 for conversion to flats but

work not yet commenced

**Risk Grade** 4 – to be watched

Current situation/ action needed

Conversion to be implemented



Name Brynhyfryd Chapel

**Address** Llangyfelach Road

Community Landore

**Ownership** Private

**Listed Building** 

ref

LB186

No

**Grade of listing** Ш

Conservation Area?

Current **Condition and** use

Chapel closed and sold

Permission granted in 2014 for conversion to children's nursery and removal of

pews.

Sunday school to rear affected by dry rot

**Risk Grade** 4 – to be watched

**Current situation/** action needed

Conversion to be implemented



Name **New Siloh Chapel** 

**Address** Siloh Road

Community Landore

**Ownership** Private

**Listed Building** 

ref

LB193 & LB 194

**Grade of listing** 

||\*

No

Conservation Area?

Current **Condition and** use

Chapel closed December 2015 and currently for sale

Main chapel is in good condition but attached lower level vestry hall (LB194) is significantly affected by dry

rot.

Risk Grade 4 – to be watched

**Current situation/** action needed

Sustainable reuse required which respected the grade

II\* listing





Name Albert Hall

Address Craddock Street, Swansea

**Community** Castle

**Ownership** Private

Listed Building LB099

ref

Grade of listing

Conservation

Area?

Current

Vacant since 2007. Weather

**Condition and** tight, but starting to

No

**use** deteriorate.

Sold at auction during 2015

**Risk Grade** 4 – to be watched

**Current situation/** Discussions needed about

action needed sustainable reuse





**Mumbles Pier** Name

**Address** Mumbles

Community Oystermouth

**Ownership** Private

**Listed Building** LB211

ref

**Grade of listing** LI

Conservation

Area?

use

No

Current **Condition and** 

with central walkway along pier for access.

**Risk Grade** 3 – at risk

Current situation/ action needed

RNLI boat house now operational

Pier stem in need of restoration



Name Castle Cinema

Address Worcester Place, Swansea

**Community** Castle

**Ownership** Private

**Listed Building** 

ref

ng LB068

Grade of listing

Conservation

Area?

Yes

Ш

Current Condition and use Lack of maintenance with vegetation becoming established on side walls and signs of cracking.

Applications for conversion to student accommodation

being considered

**Risk Grade** 4 – to be watched

Current situation/ action needed

Sustainable reuse required



Name Hendrefolian House

Address Off Hendrefoilan Avenue,

Killay, Swansea

**Community** North Killay

Ownership Private

Listed Building LB351 ref

Grade of listing ||\*

Conservation No Area?

**Current** Vacant and lack of **Condition and** waintenance

Dry rot spreading internally and has been subject to

break ins

**Risk Grade** 3 – At Risk

Current situation/ action needed

use

Occasional maintenance undertake, but dry rot

spreading.

Sustainable reuse required.

Level of risk increased due to spread of dry rot which is threatening the interior



Name Loughor Town Hall

**Address** 70 Castle Street , Loughor

LB051

Yes

Community Loughor

**Ownership** Community

**Listed Building** 

ref

**Grade of listing** Ш

Conservation

Area?

Current

**Condition and** 


use

**Risk Grade** 4 – to be watched

**Current situation/** action needed

Community group has proposals for sustainable reuse with community space at first floor brought back into use and flat on ground floor refurbished

shell is structurally siund



Name Capel Salem (Capel y

Cwm) Old Chapel

Address Cwm Chapel Road,

Bonymaen, Swansea

**Community** Bonymaen

**Ownership** Private

Listed Building

ref

LB348

Grade of listing

Conservation

Area?

No

**Current Condition and** 

use

Fire damaged. Standing walls only. No internal features, windows or roof.

**Risk Grade** 1 – Extreme Risk

Current situation/ action needed

Listed Building Consent for residential conversion to 8 flats expired on March

2013.



Name Allt-y-fanog

Address Rhyndwyclydach, Mawr,

Swansea

**Community** Mawr

**Ownership** Private

**Listed Building** 

ref

LB212

Grade of listing

Conservation

Area?

No

Current
Condition and

use

Isolated rural location.

Long running lack of

maintenance.

Timber lintels have rotted away and stonework has

partially collapsed

**Risk Grade** 1 – Extreme Risk

Current situation/ action needed

Potential for reuse as a 'heritage holiday let'
No work since 2013



Name Gazebo and attached walls

of former Kilvrough Manor

Nursery

LB457

Address Pennard, Swansea

**Community** Pennard

**Ownership** Private

**Listed Building** 

ref

Grade of listing LI

**Conservation** No

Area?

Current

Listed in a ruinous state

**Condition and** 

use

**Risk Grade** 2 - Grave risk

Current situation/ action needed

Discussions undertaken with owner about use of the

wider site.



Name Smelting shed, former

Upper Bank Works

**Address** Upper Bank, Landore

**Community** Bonymaen

**Ownership** Private

**Listed Building** 

ref

LB490

Grade of listing LI

Conservation

Area?

No

Current

**Condition and** 

use

Lack of maintenance

**Risk Grade** 3 – at risk

Current situation/ action needed

Building not in use. Listed building consent was

granted (ref 2010/1704) for

conversion to 12

apartments but this has not been implemented. Building

currently for sale.



Name Whiteford Light House

Address Whiteford Burrows,

Swansea

**Community** Gower

**Ownership** Private

**Listed Building** 

ref

LB418

Grade of listing ||\*

Conservation

Area?

use

No

**Current** Derelict

**Condition and** 

Also a Scheduled Ancient


Monument

**Risk Grade** 3 – at risk

Current situation/ action needed

In exposed maritime

location



Name St Pauls Parish Church

Address Cwm Level Road, Plasmarl,

LB184

Swansea

**Community** Landore

**Ownership** Private

Listed Building ref

Grade of listing

Conservation

Area?

No

**Current Condition and** 

use

Lack of maintenance.

Sold by church and now vacant – proposals for conversion to flats.

Building deteriorating due to

areas of water ingress

**Risk Grade** 4 -to be watched

Current situation/ action needed

No proposals at present.



Name Church of Saint John the

**Baptist** 

Address High Street, Clydach,

Swansea

LB495

**Community** Clydach

**Ownership** Private

**Listed Building** 

ref

Grade of listing LI

Conservation

Area?

Current

Condition and

use

Lack of maintenance.

No longer in ecclesiastical

use

No

**Risk Grade** 4 – to be watched

Current situation/ action needed

Proposals for a conversion

to residential

accommodation (ref

2010/1060) were withdrawn due to concerns about the close relationship to the INCO industrial site.



Name 4. Devon Terrace, Ffynone

**Address** Uplands, Swansea

Community Uplands

**Ownership** Private

**Listed Building** 

ref

LB261

**Grade of listing** Ш

Conservation

Area?

Yes

Current **Condition and** 

use

Still in residential use.

Lack of maintenance.

Urgent works undertaken during 2015 to make

balustrade and render safe

**Risk Grade** 3 – At Risk

**Current situation/** action needed

Risk grade increased due to

further deterioration and

partial occupation



Name Barn attached to Church with

Roadside Range

Address Llangennith, Swansea

Community Llangennith, Llanmadoc and

LB412

Cheriton

**Ownership** Private

**Listed Building** 

ref

Grade of listing

Conservation

Area?

Yes

Current Condition and use A section of the barn abutting the church tower has been

demolished at some stage

Some barns still in use, but general issue of lack of

maintenance.

Also a number of unlisted curtilidge buildings on site

**Risk Grade** 4 -to be watched

Current situation/ action needed

Potential to convert to a variety of

uses.



Name The Belvedere

Address Saunders Way, Sketty Park,

Swansea

**Community** Sketty

**Ownership** Private

Listed Building

ref

LB199

Grade of listing

Conservation

Area?

No

Current He Condition and ro

use

Home to significant bat roost of various species.

Sold by the Council in 2015

**Risk Grade** 3 – at risk

Current situation/

No proposals at present

action needed No work since 2013



Name Llanrhidian Lower Mill and

Mill Pond Wall

Address Llanrhidian, Swansea

**Community** Llanrhidian Lower

**Ownership** Private

Listed Building LB421 & LB>>>>

ref

Grade of listing

**Conservation** Yes

Area?

**Current** Lack of maintenance

**Condition and** 

use

**Risk Grade** 4 – to be watched

**Current situation/** 

action needed

No proposals at present



Name St John's Church

**Address** Woodfield Street, Morriston

Community Morriston

**Ownership** Private

LB227 **Listed Building** 

ref

**Grade of listing** Ш

Conservation

Area?

use

Yes

Current **Condition and** 

Church no longer used for worship and now in private ownership. Lack of

maintenance.

Building struck in 2016 by

**HGV** but declared structurally sound

**Risk Grade** 4 – to be watched

Current situation/ action needed

Listed building consent (ref 2007/1503 and 2007/1499)

for conversion to 6 apartments is still to be determined and is awaiting

further information.



Name North farmyard range at

Bryn-rhos

Address Swansea Road,

Penllergaer, Swansea

**Community** Penllergaer

**Ownership** Private

Listed Building

LB474

ref

Grade of listing

**Conservation** No

Area?

Current

Lack of maintenance

**Condition and** 

use

**Risk Grade** 4 – to be watched

Current situation/ action needed

No proposals at present

Part of a larger farm complex with other listed

buildings



Name Lime Kiln

Address Castle Road, Mumbles,

Swansea

**Community** Oystermouth

**Ownership** Private

**Listed Building** 

ref

LB383

Grade of listing

Conservation

Area?

No

**Current** Emergency partial

**Condition and** 

use

demolition undertaken 2011

**Risk Grade** 3 – at risk

Current situation/ action needed

Current Listed Building and Planning applications to partly rebuild ref 2011/1609 and 2011/1702 approved by

Area 2 Development Control Committee in October 2012 and ratified by Cadw in November

2012.



Name Caer Eithin Engine House,

Berthlwyd Colliery

Address Three Crosses, Swansea

**Community** Llanrhidian Higher

**Ownership** Private

Listed Building L

ref

LB431

Grade of listing

Conservation

Area?

No

Current

**Condition and** 

use

Listed in a ruinous state

**Risk Grade** 1 – Extreme Risk

Current situation/ action needed

Potential to tackle with an application for funding to the Gower Historic Landscapes

Project (HLF)



Name Circular Pigsty at Beili Glas

Address Cefn Drum, Pontarddulais,

Swansea

**Community** Pontarddulais

**Ownership** Private

Listed Building L

ref

LB196

Grade of listing

Conservation

Area?

No

**Current Condition and** 

Jonaition ar

use

Lack of maintenance

**Risk Grade** 3 – at risk

Current situation/ action needed

Potential to tackle as community project?



Name Circular Pigsty near Pill

House

**Address** Llanmadoc Swansea

Community Llangennith, Llanmadoc and

Cheriton

**Ownership** Private

**Listed Building** 

LB417

ref

**Grade of listing** Ш

Conservation

Area?

No

Current

**Condition and** 

use

Lack of maintenance

3 – at risk Risk Grade

Current situation/ action needed

Potential to tackle through Gower Historic Landscapes

Project (HLF)



Name Limekiln below Weobley

Castle

Address Llanrhidian, Swansea

**Community** Llanrhidian Lower

**Ownership** Private

**Listed Building** 

ref

LB422

Grade of listing

Conservation

Area?

No

**Current** Lack of maintenance and **Condition and** potential disruption by

use

vegetation

**Risk Grade** 3 – at risk

Current situation/ action needed

Potential to tackle through Gower Historic Landscapes

Project (HLF)



Name Penrice Castle Ruins and

Dovecote

Address Penrice, Swansea

**Community** Penrice

**Ownership** Private

**Listed Building** 

LB041 & LB365

ref

Grade of listing

Conservation

No

Area?

Current

**Condition and** 

use

Located in a Historic Park

Also a Scheduled Ancient

Monument

**Risk Grade** 4 – To be Watched

Current situation/ action needed

Part of a programme of works at Penrice Castle which is being overseen by

Cadw



Appendix 1: Buildings and structures removed from at risk register between January 2014 and December 2015 following completion of repairs

Name Canal boundary wall

Address Former Hafod

Copperworks, Landore,

Swansea

**Community** Landore

Ownership Council

**Listed Building** 

LB329

ref

Grade of listing

Conservation

Area?

No

**Current Condition and** 

Condition and use

Completely repointed and reduced in height as part of Morfa Road proposals.

Risk Grade 1 – good

Current situation/ action needed

Removed from Building at



Name Hafod Lime Kiln

Address Neath Road, Landore,

Swansea

**Community** Landore

Ownership Council

**Listed Building** 

ref

LB059

Grade of listing

Conservation

Area?

No

Current

Condition and

use

The kiln has been

consolidated and repointed as part of the Morfa Road

project.

Risk Grade 4 - Good

Current situation/

Removed from Building at



Name Tramway Pillar

Address Hafod Copperworks off

Neath Road, Landore,

Swansea

**Community** Landore

Ownership Council

**Listed Building** 

ref

LB058

Grade of listing LI

**Conservation** No

Area?

Current

Repaired and repointed

**Condition and** 

use

**Risk Grade** 4 - Good

Current situation/ Removed from Building at



Name Copper slag abutment

Address Hafod Copperworks off

Neath Road, Landore,

Repaired and repointed

Swansea

LB057

**Community** Landore

Ownership Council

**Listed Building** 

ref

Grade of listing

**Conservation** No

Area?

Current
Condition and

use

Risk Grade 4 - Good

Current situation/ Removed from Building at



Name Swiss Cottage

Address Singleton Park, Sketty,

Swansea

**Community** Sketty

Ownership Council

Listed Building

ref

LB235

Grade of listing

Conservation

Area?

Yes

**Current** Completely restored as

Condition and she

use

shell

Located in a Historic Park

**Risk Grade** 5 – Not at Risk

**Current situation/** To be removed from action needed Building at Risk Register



Name Scotts Pit Engine House

Address Gwernllwynchwyth Road,

Heol Las, Birchgrove,

Swansea

LB489

**Community** Llansamlet

Ownership Council

Listed Building

ref

Grade of listing

**Conservation** No

Area?

CurrentVegetation removal andCondition andmasonry repairs undertaken

**use** in 2014

Risk Grade 4 - Good

**Current situation/** Removed from Building at



Name Roman Bridge

**Address** Mumbles Road, Blackpill,

Swansea

Community Sketty/Mayals

**Ownership** Council

**Listed Building** 

ref

LB238/241

**Grade of listing** LI

Conservation

Area?

No

Current Bridge repaired in situ during 2014/15 and now **Condition and** use

open to public use

Risk Grade 4- Good

Current situation/ Removed from Building at

Risk Register action needed



Name Observatory, Penllagear

Address Grounds of Council Offices,

Penllergaer, Swansea

**Community** Penllagear

Ownership Council (leased to others)

**Listed Building** 

ref

LB477

Grade of listing ||\*

Conservation

Area?

No

Current
Condition and

use

External shell fully restored and drum made to rotate

**Risk Grade** 5 – Not at Risk

Current situation/ action needed

Leased to the Penllergaer

Trust.

To be removed from Building at Risk Register

